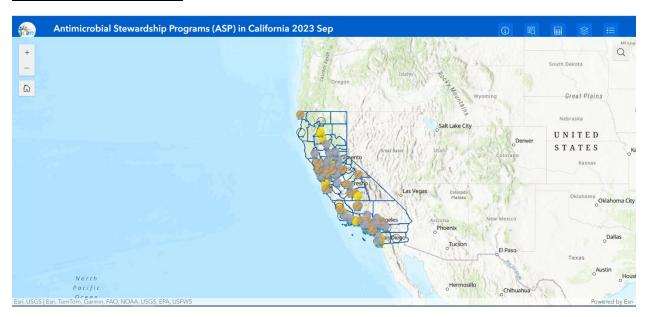
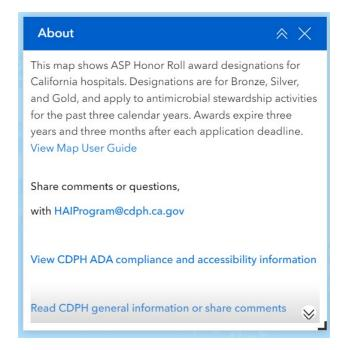
Antimicrobial Stewardship Programs (ASP) Honor Roll Map User Guide

Updated March 25, 2024

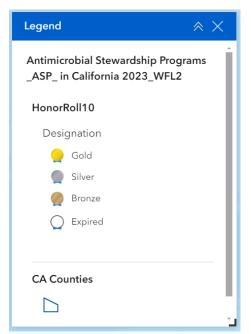
Map User Interface











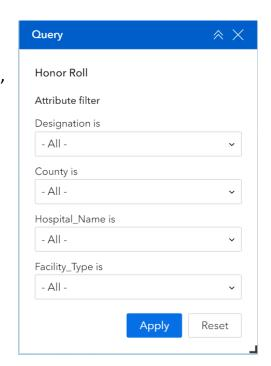
Query Tool:

Query by designation, county, hospital name, facility type or by all four (designation/county/hospital name/facility type).

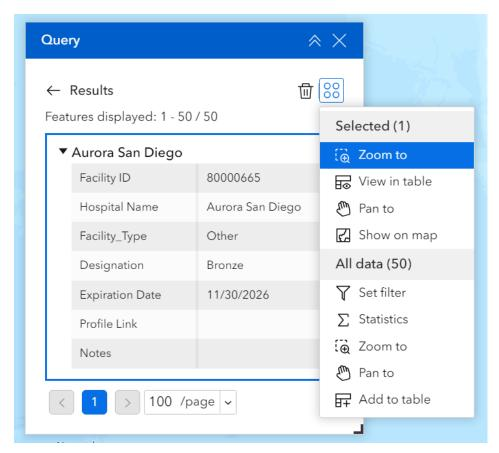
Once an item is selected from one of the drop-down fields, you can click "Apply" to view the results of the query.

For example, if a user selects the "Bronze" designation and clicks apply, a list of the results will appear.

Then the user can click on a specific facility

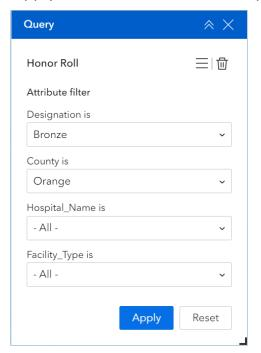


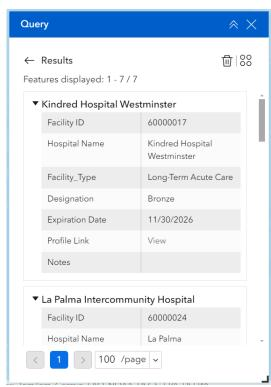
and then click the action icon and "Zoom to" to zoom to the location.



Multiple items can be selected from the drop-down fields. For example, a user can select the "Bronze" designation, and "Orange" for County, and then click

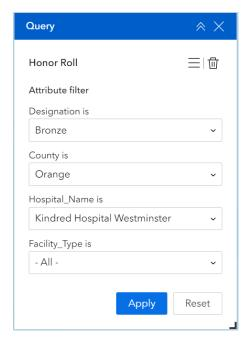
"Apply." A list of the results is displayed.



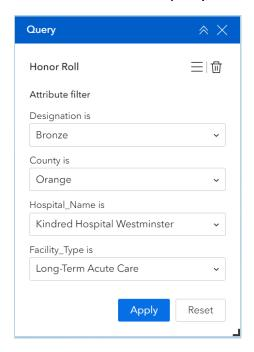


The user also has the option to query by three of the drop-down selections or query by all four selections as shown below.

Three item selection query:



Four item selection query:



Navigation Buttons:

- + + Z
 - + Zoom In button
 - Zoom Out button

Zoom in by **double clicking** an area, hold **shift and drag a box** around an area on the map or click on the button.

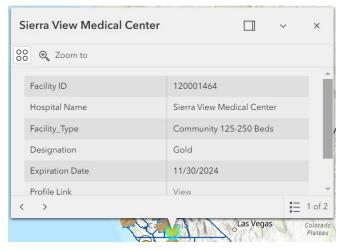
As you zoom in the background map will display more details.

Zoom out by clicking on ___ button.

Click on the home button to return to the map extent.

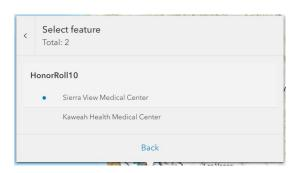
When a user clicks on a symbol such as a gold medal, a silver medal or a bronze medal, a popup window will be displayed to show more facility detail.

Popup:

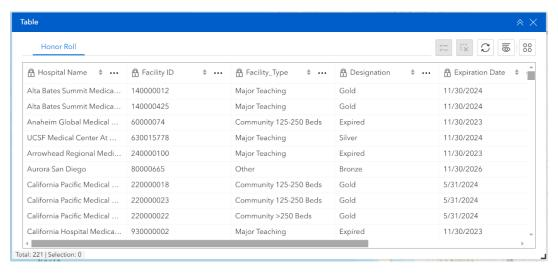


The popup window shows Facility name, Facility ID, Designation, Expiration Date, Notes and Profile Link URL. User can click "Zoom to" to zoom into the specified location.

Note: in the sample above indicates you have clicked on two designation icons. Click to see the other one:



Table



You can now view the Honor Roll Designations in a table format.

Alternatively, you can click on a single facility on the map, click the action icon, and select "View in table":



The attribute table will open, and the individual hospital you selected can now be viewed in a table view.